NOTICE OF CHANGE OF LAND USE AND INTENT TO CONSIDER AN ORDINANCE

The Santa Rosa County Zoning Board and Board of County Commissioners will conduct public hearings to consider a change of land use and/or rezoning of land areas depicted on the maps within this advertisement. The hearings are scheduled as follows:

Zoning Board (to consider and make a recommendation on the proposals):

Thursday, January 11, 2024, at 6:00 p.m.

Board of County Commissioners (to consider adoption of the ordinance):

Thursday, January 25, 2024, at 5:00 p.m.

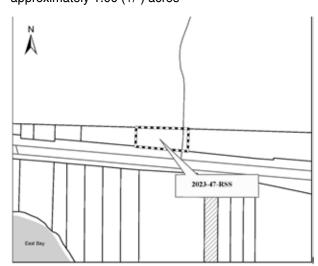
The Zoning Board meeting and the Board of County Commissioners meeting will be held at the Santa Rosa County Administrative Center in the Board Meeting Room, 6495 Caroline Street, Milton, Florida. At the public hearings, the Zoning Board and Board of County Commissioners shall consider the ordinances entitled:

Ordinance 1:

AN ORDINANCE RELATING TO SANTA ROSA COUNTY, FLORIDA; AMENDING ORDINANCE 21-19 AS AMENDED; AMENDING THE ZONING DISTRICTS AS DEPICTED IN THE ATTACHED MAPS; APPROVING THE AMENDMENTS TO THE OFFICIAL ZONING MAP OF THE LAND DEVELOPMENT CODE AS DEPICTED IN THE ATTACHED MAPS; AMENDING ORDINANCE 2021-13; AMENDING THE FUTURE LAND USE MAP OF THE SANTA ROSA COUNTY COMPREHENSIVE PLAN; CHANGING THE LAND USE CLASSIFICATIONS AS DEPICTED IN THE ATTACHED MAPS; PROVIDING FOR CODIFICATION; AND PROVIDING FOR AN EFFECTIVE DATE.

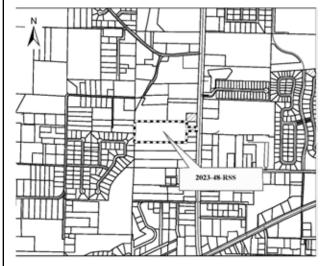
Zoning District Amended: from R1 (Single Family Residential) to HCD (Highway Commercial Development) - total approximately 1.00 (+/-) acres

Future Land Use Amended: from SFR (Single Family Residential) to COMM (Commercial) – total approximately 1.00 (+/-) acres



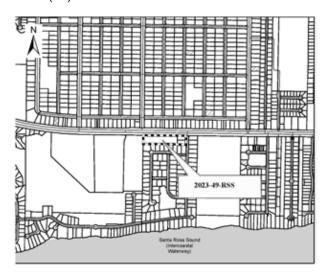
Zoning District Amended: from AG-RR (Rural Residential Agriculture) to R2 (Medium Density Residential) - total approximately 10.00 (+/-) acres

Future Land Use Amended: from AG-RR (Agriculture Rural Residential) to MDR (Medium Density Residential) - total approximately 10.00(+/-) acres



Zoning District Amended: from HCD (Highway Commercial Development) & NC (Neighborhood Commercial) to R3 (Medium High Density Residential) - total approximately 4.45 (+/-) acres

Future Land Use Amended: from COMM (Commercial) to RES (Residential) - total approximately 11.91 (+/-) acres



Zoning District Amended: from R1 (Single Family Residential) to HCD (Highway Commercial Development) - total approximately 6.71 (+/-) acres

Future Land Use Amended: from SFR (Single Family Residential) to COMM (Commercial) - total approximately 6.71 (+/-) acres



Zoning District Amended: from AG2 (Agriculture District 2) to AG1 (Estate Residential Agriculture)- total approximately 30.00 (+/-) acres

Future Land Use Amended: from AG (Agriculture) to AG-ER (Agriculture Estate Residential) - total approximately 30.00 (+/-) acres



Zoning District Amended: from AG2 (Agriculture District 2) to AG1 (Estate Residential Agriculture)- total approximately 20.8 (+/-) acres

Future Land Use Amended: from AG (Agriculture) to AG-ER (Agriculture Estate Residential) - total approximately 20.8 (+/-) acres



Zoning District Amended: from AG2 (Agriculture District 2) to AG1 (Estate Residential Agriculture)- total approximately 10.00 (+/-) acres

Future Land Use Amended: from AG (Agriculture) to AG-ER (Agriculture Estate Residential) - total approximately 10.00 (+/-) acres



The proposed ordinance and map may be inspected by the public prior to the above scheduled meetings at the Santa Rosa County Planning Department, 6051 Old Bagdad Highway, Milton, Florida. The agenda and backup documentation will be available via the Meetings & Agendas Page of the County's website at www.santarosa.fl.gov approximately 1 week prior to each scheduled meeting. Interested parties may appear at the meetings and be heard with respect to this proposed ordinance. All interested parties should take notice that if they decide to appeal any decision made by the Santa Rosa County Board of County Commissioners with respect to any matter coming before said Board at said meeting, it is their individual responsibility to insure that a record of proceedings they are appealing exists and for such purpose they will need to insure that a verbatim record of the proceedings is made, which record shall include the testimony and the evidence upon which their appeal is to be based.

Santa Rosa County adheres to the Americans with Disabilities Act and will make reasonable modifications for access to this meeting upon request. Please call Santa Rosa County Planning, Zoning and Development Division at (850) 981-7086 to make a request. For the Hearing-Impaired, 1-800-955-8770 (Voice). Requests must be received at least 48 hours in advance of the meeting in order to provide the requested service.

ML2771